Record Wild Dog activity in WildDogScan

Are Wild Dogs causing problems in your local area?

Record information into WildDogScan to help protect farmers and biodiversity.

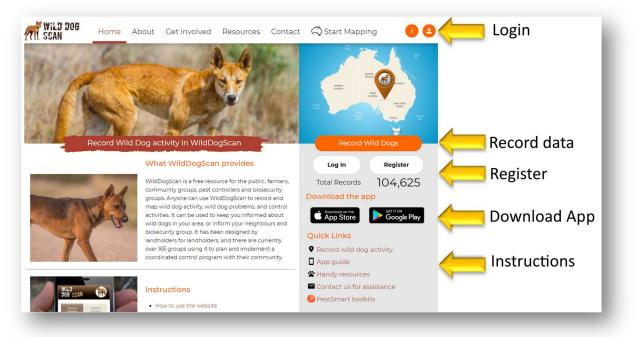
WildDogScan is a free community resource for monitoring, mapping and managing wild dogs. People are using WildDogScan to record wild dog activity and coordinate local control programs. It can be used by landholders, community groups, local government, pest controllers and biosecurity organisations. Please read the instructions below to use the website, map and Phone App. Please print this information as needed.

How to use the website - www.wilddogscan.org.au

The WildDogScan website contains everything you need to know about using the resource, plus helpful glovebox guides. The following link contains instructions on how to use the website, including how to add a new record, view your own records, and how to view record from members in your local landholder group.

https://www.feralscan.org.au/wilddogscan/pagecontent.aspx?page=wilddog_howtousethewebsite

Website features



How to use the Mobile App

The FeralScan App is available to download free-of-charge from the AppStore and Google play store. It can be used by anyone to record information about wild dogs anywhere, including areas <u>without</u> mobile reception. You can record sightings and evidence of wild dogs, attacks, and control actions. To find out how to use the App – please read: www.feralscan.org.au/wilddogscan/pagecontent.aspx?page=wilddog_howtousetheapp

Download the App





Refer to these simple instructions when using the App to record wild dog sightings, attacks or control actions. These are available on the Website.

How to record wild dog sightings or activity

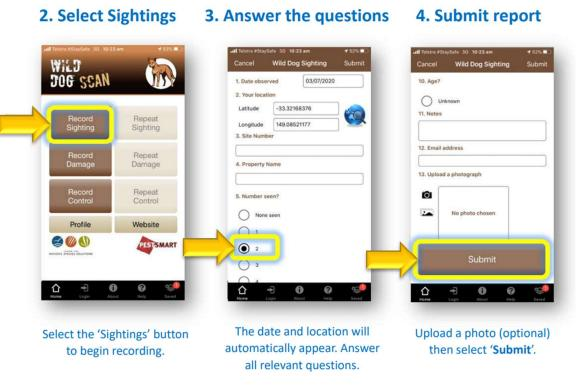
How to record wild dog impacts

How to record wild dog control activities

Recording wild dog information in 4 simple steps



From the app home screen select the wild dog image.

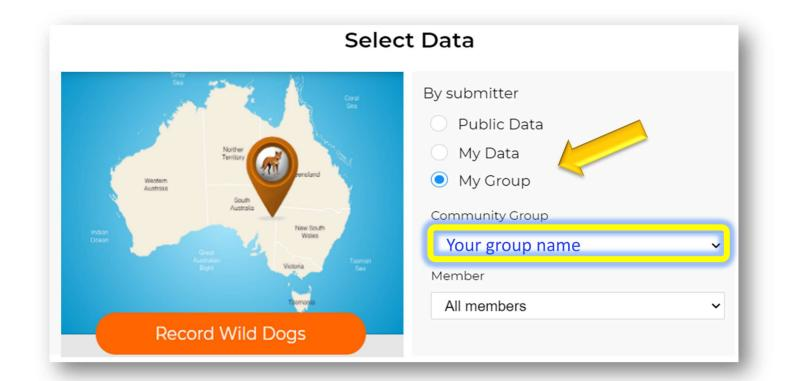


Watch the WildDogScan video: <u>https://youtu.be/EWx4hUh1JPw</u>

How to view data from your entire group

If you are part of a Private Group using FeralScan, you can view all the records from members of the Group on the map. Follow the steps below.

- 1. Open the website, and Login
- 2. Open the Map
- 3. Click on 'Select Data'
- 4. Select your group name, and 'View on Map'



Contact us for assistance



The FeralScan coordinators (Peter West and Emma Sawyers) are available to provide assistance and informal training sessions (online or face-to-face) to you and your local community.

Please contact the coordinators via <u>feralscan@feralscan.org.au</u> or phone 0407 622 191











